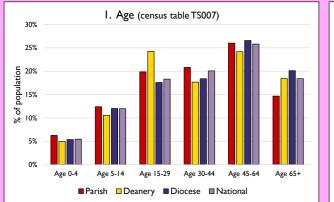
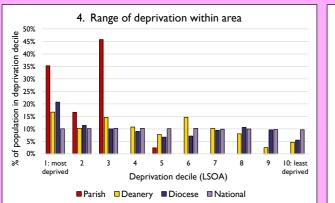
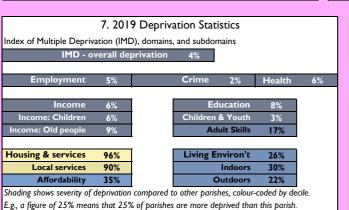
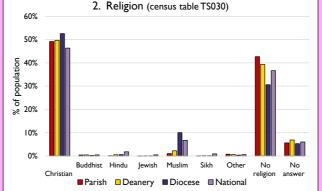
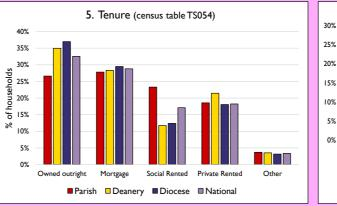
National Census 2021 Dashboard for the Parish of Skerton: St Luke in the deanery of LANCASTER and MORECAMBE











	Parish	Deanery	Diocese	National
Population	8,192	114,720	1,384,414	56,506,784
Occupied households	3,677	47,426	587,351	23,444,438
Living in households	8,190	106,638	1,355,800	55,542,946
Average household size	2.23	2.25	2.31	2.37
Living in communal estab'ts	2	8,082	28,614	963,838

Parish	530256	St. Luke Skerton
Deanery	53204	LANCASTER and MORECAMBE
Diocese	3	Blackburn

Notes & definitions

Census and deprivation statistics have been mapped onto parish boundaries, and are therefore approximations.

Census data as shown in figures 1-3,5, & 6 are derived from the National Census 2021 produced by the Office of National Statistics (ONS).

For details from ONS see: https://www.nomisweb.co.uk/sources/census_2021 .

Deprivation statistics are derived from the English Indices of Deprivation 2019, produced by the Ministry of Housing, Communities & Local Government. More details can be found at: https://www.gov.uk/government/statistics/english-indices-of-deprivation-2019.

Deprivation statistics are published at LSOA level. Figure 4 shows how the population of each area is split across LSOAs, categorised by LSOA deprivation decile. For more detailed parish census and deprivation information, see: https://www.churchofengland.org/about/data-services/resources-publications-and-data#na . For an interactive map showing parish deprivation and census statistics, see: http://arcg.is/IRaS4CS.

100% 90%

80%

70%

20%

10%

0%

Asia

Black

population 60% 50%

٩ 40%

% 30%

30%

20%

15%

10%

5%

0%

One

person

Parish deprivation statistics in figure 7 are colour-coded by parish deprivation decile:

<most deprived<="" th=""><th colspan="4"> Medium</th><th colspan="3"> Least deprived></th></most>				Medium				Least deprived>		
Coding	5%	15%	25%	35%	45%	55%	65%	75%	85%	95%

Produced by the Data Services Team, Church House, Great Smith Street, London SWIP 3AZ. Date of production: 27/2/2024. Version 32; index: 10854

Every effort has been made to ensure that data are reliable. We would be grateful to be notified of errors and to receive comments/suggestions: please email statistics.unit@churchofengland.org

One Single Single Single Single Single person, family, all family, no family. family, all family. aged 66+ children dependent children other other

3. Ethnic group (census table TS021)

Mixed

■ Parish □ Deanery ■ Diocese □ National

6. Household composition (census table TS003)

White

Other

Other, inc.

all

THE CHURCH OF ENGLAND

. aged 66+ students, children non-dep'n't all aged 66+ ■ Parish □ Deanery ■ Diocese □ National

Parish, Deanery and Diocese codes